(800) 492-3711 (205) 247-3636

Outdoor Alabama (ADCNR)

www.aces.edu/counties/Coosa www.gsa.state.al.us/publications.aspx

www.alabamascenicrivertrail.com/

www.outdooralabama.com/ www.google.com/earth/index.html

For larger, more detailed images of locations along the creeks, go to Google Earth.





The Alabama Cooperative Extension System and the Coosa Valley Resource Conservation and Development Council are providing this information as a public service. Anyone using this document must assume all personal risk and liability. Project team: Roger Vines, County Extension Coordinator, Coosa County; Bruce Dupree, Extension Specialist, Art Design, Auburn University;

Published by the Alabama Cooperative Extension System (Alabama A&M University and Auburn University), an equal opportunity educator and employer

@ 2011 by the Alabama Cooperative Extension System. All rights reserved.

below are equivalent:

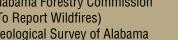
N 25.124167 (.124167 degrees x 60 minutes per degree = 7.45 minutes)





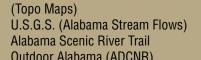




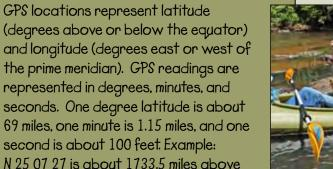


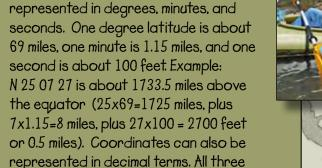












N 25 07.45 (0.45 minutes x 60 seconds per minute = 27 seconds)

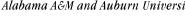
N 25 07 27 (degrees, minutes, and seconds)



**Last Cahaba Lilies** 








Chuck Browne, County Extension Coordinator, Lee County; Shane Harris, County Extension Coordinator, Tallapoosa County; David Kelley, Volunteer



# A Note About GPS





N 32° 53' 05.2"



N 32° 54' 08.6"

















Hatchet Creek To Sylacauga















N 32° 58' 24.7" W 86° 10' 59.1







N 33° 00' 37.0" W 86° 08' 29.2





N 33° 01' 34.4"















water stretches of Hatchet Creek is ore than a wilderness adventure—it's a ory lesson. In the 1830s, the earliest ning cotton, sawing lumber, and weavin oth. The foundations of these remain work daus to relax alona the creek. Best known among the fun spots was Traveler's stillery, and barroom. The comina of the War Between the States brought life-alterin changes to the people of the region, while the creek rolled on, responding only to the

n the following years—in good times and ants were built along the banks. While ree-flowing stream inviting adventurers to embrace the serenity of its unbroken walls of green and the roar of its rapids.